# Greenways Loop

Maryland Road to Jubilee Parkway



Workshop January 25, 2012





#104-950 Alder Street,

Campbell River, B.C., V9W 2P8 highland@highland-eng.ca 1614.DWG

www.highland-eng.ca

# Agenda

6:45 Doors Open

7:00 Presentation

7:45 Workshop

9:00 Question and Answer







# **Project Context**

- Several trail pieces in place:
  - Rotary Seawalk
  - ERT Trail
  - Jubilee Trail
- Greenways Loop
  - Joins these pieces to create a loop
  - Maryland to Jubilee Parkway is a key piece.

# Meeting Objectives

- Introduce the project
- Identify site constraints
- Think about opportunities
- Consider options
- Gain input from interested public about values that should guide the project

## Study Location

- Along South Island Highway (19A)
- Ends at existing trail at Jubilee Parkway (near entry sign)
- Starts at south end of existing Seawalk (near Maryland Rd)



# Site Analysis

#### Constraints:

- Existing trees
- Steep sideslopes
- Open ditches
- Overhead utilities
- Underground utilities
- Split jurisdiction
   (City, Electoral Area D, Ministry of Transportation)





# Site Analysis

#### Opportunities:

- Existing City Park
- Frontage roads
- Existing road shoulders
- Path right of way
- Informal trail use



### **Alternatives**

- Long Term Ideal
- Short Term Alternatives
  - Option A
  - Option B

# Long Term Ideal

## Existing



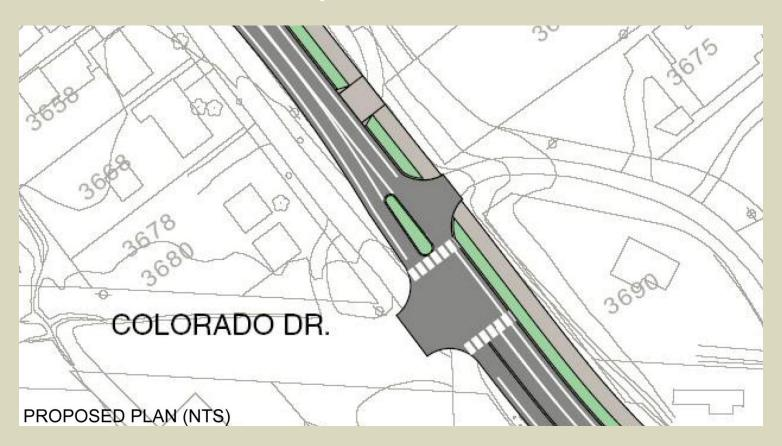
# Long Term Ideal

### Proposed



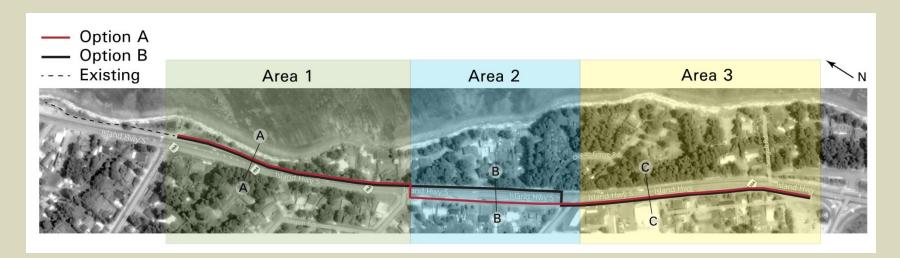
## Long Term Ideal

### Proposed Plan



## Context

## Proposed Plan



## Option A

#### Features:

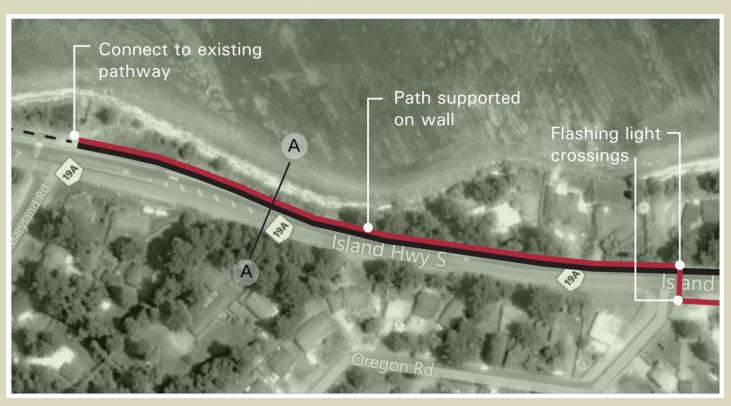
- Extends Seawalk on water side up to Washington Dr.
- Flashing light crossing at Washington Dr. intersection
- Shares frontage road Washington to Colorado
- Concrete barrier protected walk at Ocean Grove Store
- New right of way to formalize informal walk
- Connect to existing frontage road and trail at Jubilee Parkway near existing sign.

## Option B

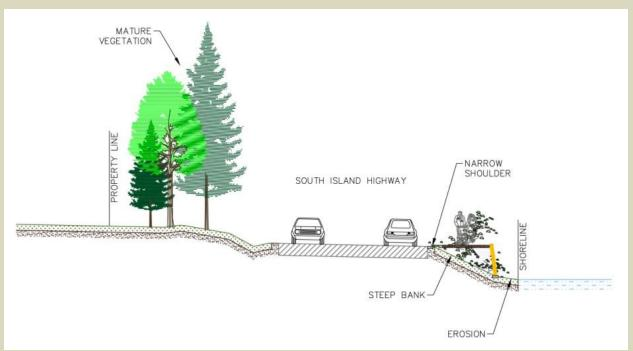
#### Features:

- Extends Seawalk on water side all the way up to Colorado Drive
- Flashing light crossing at Colorado Dr. intersection
- Otherwise similar to Option A

### Proposed Plan



#### **Section AA Proposed (NTS)**



#### **Constraints:**

- Narrow shoulder
- Beach erosion
- Steep slope
- Environmentally sensitive area
- Mature trees
- Property rights
- Driveways

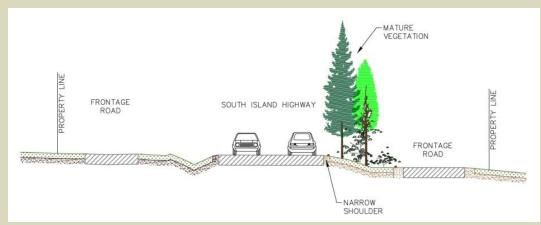
### Proposed Plan – Option A



### Proposed Plan – Option B



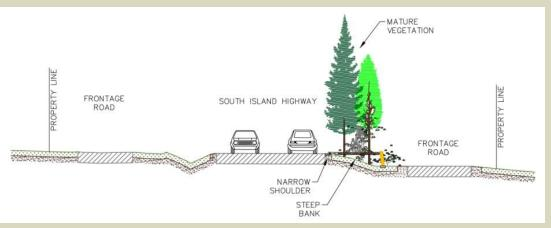
#### Option A – Section BB (NTS)



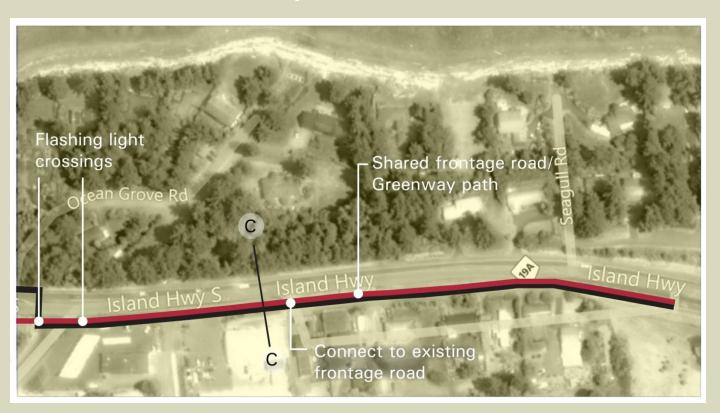
#### Option B – Section BB (NTS)

#### **Constraints:**

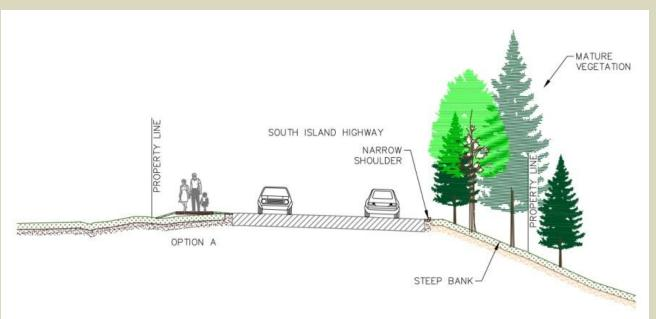
- Narrow shoulder
- Mature vegetation
- Lane access



### Proposed Plan



#### **Section CC Proposed (NTS)**



#### **Constraints:**

- Narrow shoulder
- Steep slope
- Mature vegetation
- Acquire SRW from property

# **Evaluating the Options**

#### Values to Consider

- Safety of trail use
- Safety of trail highway crossing
- Accessible to target trail uses (walking, jogging, cycling, inline skates, disabled?)
- Maximum views of the waterfront
- Minimum environmental impact
- Minimize impacts on existing trees
- Minimize need for walls on steep sideslopes

# **Evaluating the Options**

#### Values to Consider

- Minimize costs of adapting overhead and underground utilities, drainage
- Minimize costs of new paving
- Minimize need for new right of way purchase
- Gain Ministry of Transportation acceptance
- Minimize maintenance and operations cost
- Allow for Long Term Ideal to be realized
- Other?

# Small Group Workshop

- Sit in groups of 5 8
- Sit where you will hear new opinions!
- Fill out a 'consensus' response form together.
- Appoint one of your group to facilitate.
- Appoint another to record.

#### Reporting at end:

- 3-5 points of agreement
- 3-5 remaining issues

# Individual Responses

#### Individual Responses:

- Fill out your own individual response form too
- Individual responses will be collated and summarized for Council


#### Submit Your Response:

- At the designated box at the workshop
- By scan/email to
   Melissa Heidema@campbellriver.ca
- Drop it off at City Hall (second floor counter)
- Fill it out online at www.campbellriver.ca

No later than Feb 1, 2012!

#### ...towards completing the Greenways Loop!

### Thanks!







#104-950 Alder Street, Campbell River, B.C., V9W 2P8 hlghland@hlghland-eng.ca 1614.DWG

www.highland-eng.ca